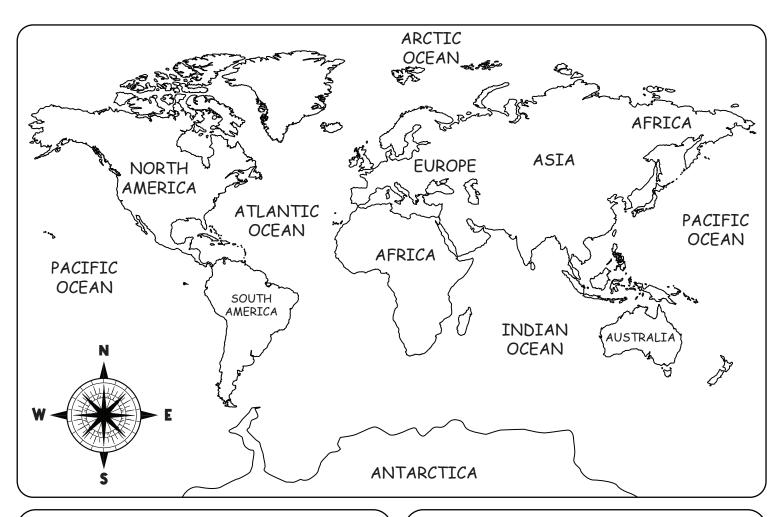
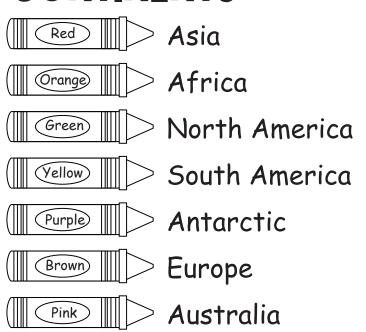
Our World On a Map



CONTINENTS



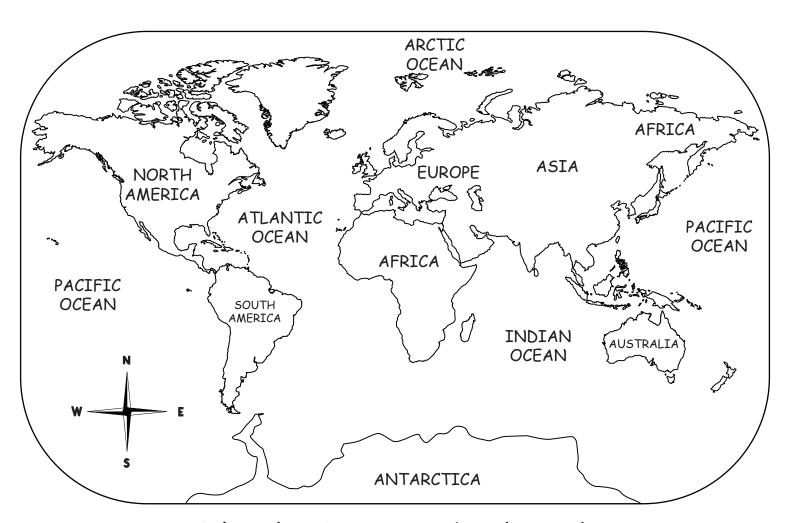
OCEANS

1	OCEANS
2	OCEANS
3	OCEANS
4	OCEANS

WHERE I LIVE

I can put a \searrow where I live on the map.

There are seven Continents on Earth



Color the Continents by the code

Africa - Green Antarctica - White

Asia - Yellow

Australia - Brown

Europe - Red

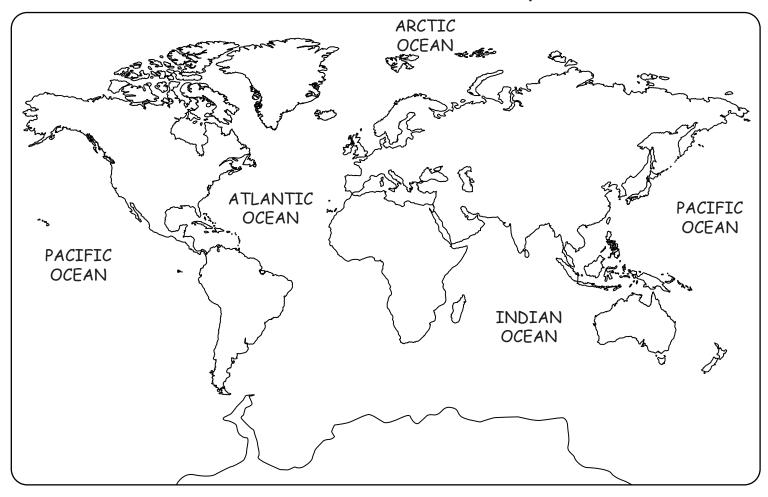
North America - Orange

South America - Orange

Color the Oceans with Blue

Name the Continents

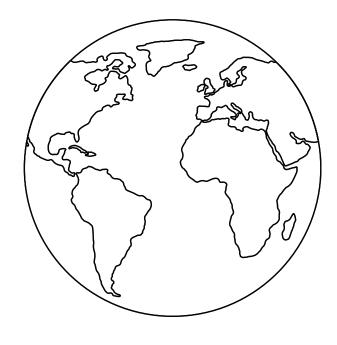
Help your child cut and paste the continent names onto the world map.



Cut and paste the continent names onto the world map.

Africa	Asia	Europe
Antarctica Australia		North America
	South America	


MY PASSPORT



PERSONAL INFORMATION

Signature:	Date of Issue:	Nationality:	Place of Birth:	Date of Birth:	Name:	

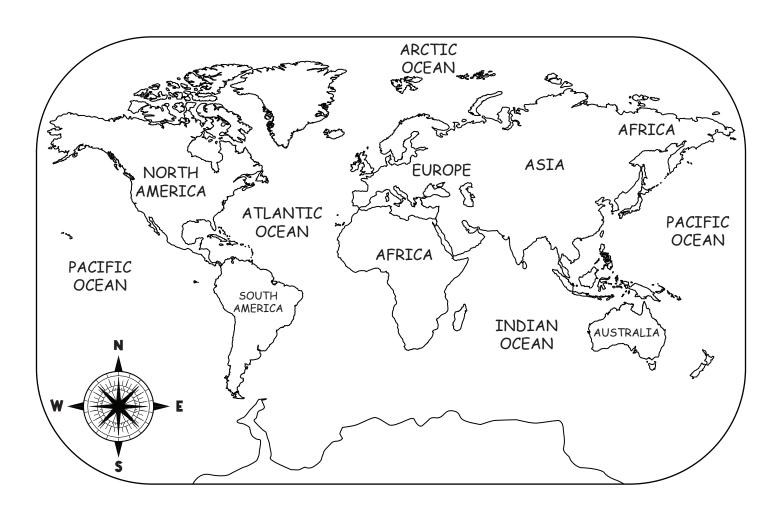
MY PASSPORT



PERSONAL INFORMATION

Signature:	Date of Issue:	Nationality:	Place of Birth:	Date of Birth:	Name:	

The Seven Continents



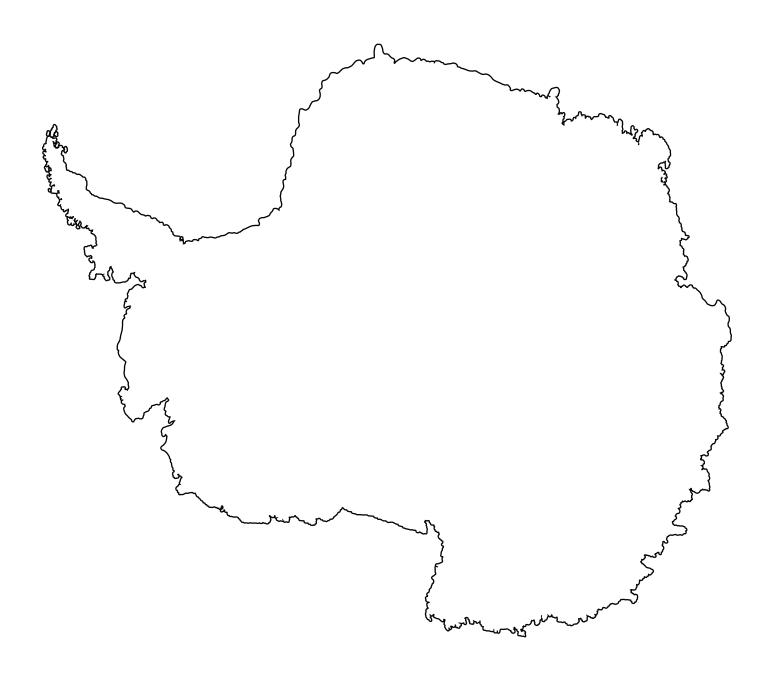
By: _____

This is Africa



Africa is the_____largest continent. There are countries in Africa. It is in both the____and___Hemispheres.

This is Antarctica



Antarctica is the continent located around the ______. It is the coldest and windiest continent. It is in the ______ Hemisphere.

This is Asia



Asia is the _____ continent. There are ____ countries in Asia. It is in the ____ Hemisphere.

This is South America



South America is the _____ largest continent. There are countries ins South America. It is in the ____ Hemisphere.

This is North America



North America is the _____largest continent. There are countries ins North America. It is in the ____ Hemisphere.

This is Europe



Europe is the _____largest continent. There are countries ins Europe. It is in the _____ Hemisphere.

This is Australia



Australia is the _____ continent. It is an island in the ____ Hemisphere.